IOWA COUNTY

HIGHWAY ACCESS CONTROL ORDINANCE

Adopted on 02/16/2010 Adopted as amended 08/18/2015 Adopted as Amended 12/18/2018 Adopted as Amended 09/09/2019 Adopted as Amended 07/20-2021 Adopted as Amended 04/19/2022

Highway Access Control

Section 1 Title and Purpose

(a) Title

This ordinance shall be known, cited and referred to as: THE IOWA COUNTY HIGHWAY ACCESS CONTROL ORDINANCE.

(b) Purpose

This Ordinance shall be established to create uniform, concise, and consistent guidance for the control of ingress/egress access to/from the County Trunk Highway System.

Section 2 Authorization, Jurisdiction and Severability

(a) Statutory Authorization

This ordinance is established by the provisions set forth in Section 86.07(2) of the State of Wisconsin Statutes and Chapter TRANS205 and TRANS231 of the Wisconsin Administrative Code.

(b) Jurisdiction

This Ordinance shall have jurisdiction over all existing or proposed accesses to County Highways within Iowa County. Standards set forth by this Ordinance apply only within the right-of-way of County Highways. Townships regulate construction of driveways beyond the right of way line. Landowners should contact their township clerk to determine what additional requirements may exist in the respective townships.

(c) Severability

Should any section, clause, provision or portion of this Ordinance be adjudged unconstitutional or invalid by a court of competent jurisdiction, the remainder of this Ordinance shall not be affected thereby.

Section 3 Definitions

For the purpose of simplicity, the following terms shall be applied as indicated throughout this ordinance.

(a) **General**

- (1) The present tense includes the future tense and the singular tense includes the plural.
- (2) The word "shall" is mandatory; the word "may/should" is permissive.
- (3) The words "used" or "occupied" also mean intended, designed or arranged to be used or occupied.
- (4) The word "person" includes any individual, firm, association, joint stock association, organization, partnership, limited, trust, body politic, governmental agency, company, corporation and includes any trustee, receiver, assignee, or other representative thereof.
- (5) All distances unless otherwise stated shall be measured in the horizontal direction.

(b) **Definitions**

<u>ACCESS</u> – Driveway or road access point for any motorized/non-motorized Vehicle, except for State of Wisconsin funded snowmobile trails.

<u>ACCESS PERMIT</u> – A permit from the Iowa County Highway and Transportation Department granting access onto a CTH.

<u>ADT</u> – Average Daily Traffic generated on a given road or highway.

<u>ALTER, MODIFY, RECONSTRUCT</u> – To change the slope, location, length, width, access point, to completely remove and rebuild in whole or in part, or to conduct any similar activity with regard to an access.

<u>COUNTY HIGHWAY</u> – Any segment of a road under the jurisdictional maintenance authority of the Iowa County Highway Department.

<u>DRIVEWAY</u> – Any access built in accordance with and to the standards of this Ordinance for motorized/non-motorized vehicles to one or more parcels.

<u>HIGH HAZARD POTENTIAL</u> – shall be a phrase utilized for driveway access locations which contribute to traffic accidents or accident history as a result of its physical location and restrictions in visibility due to terrain, highway construction, or other geographical features. May also be utilized for driveway access locations which do not meet adequate stopping sight distance criteria for visibility.

<u>HIGHWAY COMMISSIONER</u> – Iowa County Highway Commissioner or his/her designee

<u>LANDOWNER</u> – shall be the person(s) whom have legal possession of or legal access to; via an easement or other legal document, the land abutting, adjoining, and contiguous to the County highway Right-of-Way.

<u>LIMITED ACCESS HIGHWAY</u> – Highways (or segments of highways) on which access is provided with entrance and exit ramps (US Hwy 151).

NON-CONFORMING ACCESS – An access which existed prior to the adoption of this Ordinance as a point of entry to the County Trunk Highway but does not comply with the definitions of Pre-existing Use Access or Driveway. An access

<u>PARCEL</u> – The area of land within the property lines of a given piece of property.

<u>PRE-EXISTING USE ACCESS</u> – An access which existed prior to the adoption of this Ordinance and is a defined point of entry/exit to/from the County Trunk Highway as designated by at least two or all of the following:

- A. The location has an existing in place and maintained County approved Fire Number sign;
- B. Identified by having a defined driveway bed, sideslope, and culvert;
- C. Identified by having the existing asphalt surface paving notch bump outs;
- D. Identified as being notably visible on the County GIS 1968 Black and White Aerial photos.
- E. Or having a previously issued driveway permit application issued and installed under an earlier version of this Ordinance.

<u>ROAD</u> – Any road, street, alley, expressway, highway, avenue, parkway, lane, drive, boulevard, circle, bypass or other pathways intended for the use of motorized/non-motorized vehicles to obtain access to more than two parcels.

<u>ROUTINE MAINTENANCE</u> – Regular or customary maintenance activity for an access point, to include; for example, snow removal, mowing, and addition/grading of gravel for gravel driveways or road access points so long as the slope, location, length, width, or type of surface material of the driveway or access point is not substantially altered.

<u>RURAL Highway</u> – Any County Highway with a 55 M.P.H. speed limit.

<u>SEMI-URBAN Highway</u>– Any County Highway outside of the municipal boundaries of a city or village with a speed limit below 55 M.P.H.

<u>URBAN Highway</u> – Any County Highway within the municipal boundaries of a city, village, or township with a speed limit below 36 M.P.H.

Section 4 Permit Required

No access subject to this Ordinance shall be installed, altered, changed, replaced or extended until an application for an access permit has been approved by the Iowa County Highway Commissioner or his/her designee. Application forms and information can be obtained from the Iowa County Highway Department.

Section 5 Regulations

a) Non-Conforming Access

An access that existed prior to the adoption or amendment of this Ordinance; which has not been previously permitted under this Ordinance or does not fit the definition of a Driveway or a Pre-existing Use Access as defined in Section 3. A non-conforming access location is identified as not having a defined driveway access point. The presence or existence of a gate in the fence line at a point in question is not justification in itself of being a Preexisting Use Access.

A Pre-existing Use and Non-conforming access may be continued to be used although it does not meet the standards of this Ordinance. However, other than routine maintenance; any act to alter, modify or reconstruct the access; replace a culvert; reshape the approaches or drive itself; or a change in the nature of its use or the parcel's use shall require full compliance with this Ordinance. It is the responsibility of the applicant to provide adequate evidence of a Non-conforming Access or Pre-existing Use access to the Highway Commissioner.

The County will restore driveways along and as a result of Highway Improvement projects in the following manner:

- (1) A previously permitted driveway access will be restored, to the standards of this ordinance, to a substantially similar level of improvement as that which existed prior to the performance of the highway improvement project
- (2) A "Pre-existing Use Access" will be matched into the highway improvement in like / similar surface materials at the existing level of improvement width, grade, and construction between the right of way line and the improvement (IE the County will not be required to improve the drive to the standards of this Ordinance).
- (3) A "Non-Conforming Access" driveway or property entrance shall be vacated, and it shall be the responsibility of the Nonconforming Access driveway or property entrance landowner to apply for a Highway Access permit. In this situation, if no permit application is filed or the permit application is denied, the Non-Conforming Access driveway or property entrance may be determined by the Highway Commissioner to be vacated. It is the responsibility of the landowner of a "Vacated Access" driveway or property entrance to apply for a Highway Access permit to restore, alter, modify, or reconstruct highway access.

When a Non-conforming or Pre-existing Use access is identified as causing damage to the highway or shoulder, the lack of maintenance thereof causes drainage issues or obstructions to the county right-of-way, or the lack of maintenance thereof is leading to erosion of surface materials and deposits onto the county highway; the Highway Commissioner may deem the access as deficient and issue a written Notice of Deficiency and Order for Remediation. In cases of excessive surface erosion onto the highway system, the Highway Commissioner may order the landowner to pave the access portion within the right-of-way. Any access improved in response to a Notice of Deficiency and Order for Remediation shall comply with these Ordinance requirements and be required to obtain a permit.

When a Non-Conforming or Pre-existing Use access creates a high hazard potential; either due to accident history or sight visibility concerns, the Highway Commissioner is hereby authorized to declare it closed provided a new access can be provided that will serve the same purpose of the existing, in a location that is deemed a lower hazard potential. The landowner shall relocate said access to be in compliance with these Ordinance requirements, and obtain a permit. In any case, a high hazard potential access shall be encouraged to be discontinued as soon as practicable.

b) Vacated access

If the Highway Commissioner considers the use of a Pre-existing Use access to have been discontinued to the point where it is not being properly maintained, the Highway Commissioner shall notify the owner that the access is to be brought into proper condition or it will be considered vacated.

If the Highway Commissioner considers the use of a Non-conforming Access is causing damage to the Roadway or Highway infrastructure; the Commissioner shall notify the owner that the access is non-conforming, considered vacated, and its' use shall be immediately ceased by the owner.

The Notice from the Highway Commissioner shall identify what issues or concerns have led to the determination of the access to be considered vacated. For an access determination of Vacated; the landowner will be required to obtain a permit and be subject to the regulations of this Ordinance as a request for new access, including relocation if necessary. For Driveways considered as and Notice Provided as Vacated; any further usage thereof shall be ceased immediately. And, the access will no longer be considered a Non-Conforming or Pre-Existing Use access.

c) Access to Highway

- 1. Entrance upon or departure from a County Highway shall be prohibited except at Pre-existing Use accesses, Non-Conforming accesses, or permitted locations specifically designated by this section. No Nonconforming or Pre-existing Use access shall be improved; no new road or access shall be opened into or connected with any County Highway, and no previously permitted access shall be converted from one type of use access to another type of use access without an access permit in accordance with this Ordinance.
- 2. Access permits onto a County Highway shall only be granted to a landowner as defined in Section 3 of this Ordinance.
- 3. The permit applicant shall state the purposes for the type of access to be requested as one of the following, which shall set forth the requirements for construction or improvement;
 - a. TYPE A AGRICULTURAL RESIDENTIAL OR RESIDENTIAL access to one or two agricultural-residential or residential parcels. Agricultural-residential zoned properties which are also utilized as an agricultural equipment access point should be applied for as a Type B agricultural/field access.
 - b. TYPE B AGRICULTURAL/FIELD access for the primary purpose of agricultural equipment access to/from agricultural or horticultural field parcels or homesteads.
 - c. TYPE C COMMERCIAL access to residential parcels with 3 to 20 units or less or commercial/industrial land-use zoning with 25,000 square feet or less of improvements
 - d. TYPE D INDUSTRIAL access to residential parcels of 20+ units and commercial or industrial parcels with 25,000 square feet or more of improvements.

d) Access Spacing and Frequency

- (1)No more than six (6) accesses for agricultural use shall be allowed along the same side of a County Highway within a linear mile for any single property owner.
- (2) Only one access for residential use shall be allowed per a given residence. In the event where a second access for a U-shaped driveway is proposed, the minimum access spacing listed in (6) shall be met.

- (3) When a landowner requests an access to be installed within the minimum horizontal spacing distance from the property line as measured at the Highway centerline to be less than :
 - 300 feet for a Rural County Highway
 - 150 feet for a Semi-urban County Highway
 - 100 feet for an urban County Highway.
 - a. If reasonably possible given other site considerations including topography and the required sight and stopping distances; highway driveway accesses shall be shared at the property line with an adjacent parcel. In the instance of installing a shared access drive, each driveway shall require a permit and shall meet the requirements of Section (f) Design Standards of this Ordinance with exception to Existing Driveways as defined in Section 5 (a).
 - b. If an applicant does not request a shared property line access and the width of the parcel is less than the minimum horizontal spacing distance listed above, such that a highway access cannot be installed and meet the offset distances listed above; the access shall be placed to be in compliance with the required sight and stopping distances while maintaining the largest horizontal spacing distance possible given the constraints of the width of the parcel.
 - c. Otherwise, the access location shall meet the horizontal spacing dimensions listed above and be situated where topography sight and stopping distance criteria can be met.
- (4) The number of accesses for commercial and/or industrial use shall be commensurate with the demonstrated need and suitable for the anticipated traffic conditions.
- (5) When there is an option between granting an access to more than one road for a given property, the road with the lowest average daily traffic and hazard potential shall be favored.
- (6) The minimum horizontal distance between accesses along the same side of a County Highway as measured at the centerline shall be:
 - 300 feet for a Rural County Highway
 - 150 feet for a Semi-urban County Highway
 - 100 feet for an Urban County Highway
- (7) The minimum distance that an access shall be from the intersection of a public road with a County Highway, as measured to the centerline of the intersecting public roads, shall be:

600 feet for a Rural County Highway

450 feet for Semi-urban County Highway

250 feet for an Urban County Highway

Where possible, roads should not be staggered, creating "T" intersections, but connect with another road on the other side of the highway.

(8) Safety shall not be interfered with due to access locations near hills, curves, or other locations; which may not be in clear and apparent view of on-coming traffic.

e) Paved Apron

Access onto a County Highway may require a paved apron within the rightof-way of the County Highway, at the owner's expense, in instances when usage or drainage warrants as may be determined by the County Highway Commissioner.

f) Design Standards

Accesses within the County Highway right-of-way must comply with the following design standards:

- (1) CULVERTS, when required, must be at least 30 feet in length plus apron end walls, placed at a depth of at least 1 foot under the surface of the access, be a minimum of 15 inches (38.1 cm) or equivalent in diameter or as large as determined necessary for adequate drainage by the County Highway Commissioner, be at least 10 feet (3.048 m) from the end of the nearest culvert, and be constructed of corrugated metal, aluminum, or concrete, with apron end walls. High Density Poly Ethylene (HDPE) and Polypropylene (PPPE) pipe and/or apron end walls shall not be allowed; unless specified by the Highway Commissioner or his/her designee. Allowable culvert pipe materials for a given permit location will be specified on the permit at the time of issuance. Apron endwalls and bands shall be of the same material as the specified pipe.
- (2) ACCESS HEIGHT at the point of the culvert shall be equal to or lower than the level of the outside edge of the County Highway shoulder.
- (3) SLOPES to the side of the access shall not be steeper than 4 to 1 (25 percent desirable) or that of the embankment of the existing County Highway, whichever is less.
- (4) RETAINING WALLS, STONE WALLS, ETC. shall not be allowed on driveways within right-of-way.
- (5) ANY PAVEMENT surface or combination of base coarse aggregate, asphalt, or concrete shall be a minimum thickness as specified in

(12). Any pavement of access shall consist of asphalt or be similar in material to the adjoining County Highway surface (concrete shall only be allowed if the adjoining County Highway surface is concrete) to a minimum distance of 5 feet from the outside edge of the existing paved portion of the highway.

- (6) ANY PAVEMENT in the right-of-way, whether new, resurface, or replacement may be required to be replaced at the owner's expense when it causes a safety or drainage problem, as deemed necessary by the Highway Commissioner.
- (7) CROWNING of access shall be provided with a minimum pitch of 2 percent towards the side of the access. Ditches may have to be created along the driveway to accommodate runoff from the driveway entrance to control and preclude runoff entry onto the county highway.
- (8) CURB AND GUTTER shall not be allowed within the County Highway right-of- way for private accesses; except for type C or D accesses as approved on a case by case basis.
- (9) ANGLE of a driveway shall be as close to 90 degrees with the center-line of the County Highway as possible, but not less than 75 degrees.
- (10) FACING ACCESS on opposite sides of a County Highway shall be located directly opposite each other whenever possible.
- (11) SHARED ACCESS is encouraged to minimize the number of access points and interruption of traffic flow.
- (12) TYPE OF DRIVEWAY ACCESS being requested shall be specified by the landowner/applicant based on the following criterion:
 - TYPE "A" ACCESS: PRIVATE DRIVEWAYS with access to one or two zoned agricultural-residential or residential parcels must have a minimum driveway width of 12 ft. (3.6575 m) as measured at the right-of-way line and a return radius of 20 feet (6.096 m). The driveway surface shall be a minimum of 12-inches of thickness. Owner shall determine the thickness of desired paved surface, if so desired at the location. The paved surface may be asphalt, concrete, or other non-porous materials in compliance with this ordinance. For concrete surface driveways, a minimum of 6-inches of base coarse shall be installed as a sub-material. For asphaltic pavement surfaces, a minimum of 8-inches of ³/₄-inch or 1-1/₄

-inch crushed aggregate base coarse shall be installed under the asphaltic surface. For unpaved entrances, there shall be a minimum of 6-inches of nominal 3-inch to 6-inch breaker run and 6 inches of ³/₄-inch or 1-1/4-inch dense crushed aggregate base coarse. Sand or existing bedrock may be utilized to meet the breaker run requirements specified herein, if part of the natural geology of the location(see drawing attached hereto).

- b. Type "B" ACCESS standards (see diagram attached hereto) must be used for agricultural equipment access parcels or field entrances to agricultural parcels or agricultural-residential parcels or homestead access, must have a minimum driveway width of 16 ft. (4.8767m or greater) as measured at the rightof-way line, and a return radius as illustrated in the drawings attached hereto for Type B driveways. Owner shall determine overall thickness of base coarse based upon the size of equipment utilizing the access, it is recommended to follow the NRCS and FHWA guidance on base coarse design for agricultural equipment. As a minimum, the drive shall consist of 12-inches of nominal 6-inch breaker run and 8inches of nominal ³/₄-inch crushed aggregate base coarse or 1-1/4-inch crushed dense aggregate base coarse within the rightof-way. Sand or existing bedrock may be utilized to meet the breaker run requirements specified herein, if part of the natural geology of the location.
- c. TYPE "C" ACCESS standards (see diagram attached hereto) must be used for residential parcels with 3-20 units and commercial or industrial parcels with up to 25,000 square feet of improvements (2,322.5 sq. m), must have a minimum driveway width of 22 ft. or more (6.705m or greater), and radii as illustrated in the drawings attached hereto for Type C driveways. As a minimum non-paved accesses shall consist of 6-inches of nominal 6-inch breaker run and 8-inches of nominal ³/₄-inch or 1-1/4-inch dense base coarse aggregate. Accesses which contribute 101 ingress/egress uses per day or more shall have a paved surface. BYPASS LANE may be required where the ADT of the County Highway the access enters onto is 2500 or more for type C access.

- d. TYPE "D" ACCESS standards (see diagram attached hereto) must be used for residential parcels with over 20 units and commercial or industrial parcels over 25,000 square feet of improvements (2,322.5 sq. m), must have a minimum driveway width of 22 ft. or more (6.705m or greater), and return radii as illustrated in the drawings attached hereto for Type D driveways. As a minimum non-paved accesses shall consist of 6-inches of nominal 6-inch breaker run and 8-inches of nominal ³/₄-inch or 1-1/4-inch dense base coarse aggregate. Accesses which contribute to 101 ingress/egress uses or more shall have a paved surface. BYPASS LANE is required where the ADT of the County Highway the access enters onto is 1000 or more for type D access.
- (13) TURNAROUNDS should be provided on the property so that vehicles do not back out onto a County Highway.
- (14) EXISTING CTH PROPERTY including road surfaces, curbs, shoulders, slopes, ditches and vegetation shall be restored to its original condition.
 - (15)VISION CORNERS must be free of all obstructions at each access point in accordance with the applicable Vision Corner diagram attached hereto. Driveway vision corners are to be measured from a point 3.5 feet (1.0668 meter) above the driveway surface at the center of the proposed access, 15 feet (4.572 meter) back from the edge of the pavement of the County Highway, to two points 4.5 feet (1.3716 meter) above the surface of the center of the nearest oncoming lane of the County Highway in each direction, at a distance of "D" from the point where the County Highway meets the center of the proposed access. The "D" = Distance Table shall correspond to the posted speed limit of the County Highway in the vicinity of the access. If the posted speed limit of the County Highway is not given in the attached Vision Corner diagram D = Distance Table, the next highest speed limit shall be used. Signalized intersections at an access shall need to meet the standards provided for driveways, in addition to review and approval by the Highway Commissioner.

Section 6 Administration and Enforcement

(a) Administration

The Highway Commissioner is hereby authorized to administer this ordinance.

Applications for permits shall be made to the County Highway Commissioner or his/her designee who shall review the proposed development or construction and shall either grant or deny the proposed access based upon the provisions, standards, and requirements of this ordinance, within fifteen (15) working days. A working day shall be determined as those days in which the County Highway Department performs its' daily operations.

(b) Interpretation

All restrictions on the use of land are restricted to the objects, growth, and use of land within the right-of-way of the Iowa County Highways. Whenever it is questionable as to whether or not an object or a part of an object is within the jurisdiction of this ordinance, the entire object shall be considered to be entirely within.

(c) Permits for Driveways and Obstructions such as Fences, Shrubs, Etc., On Highway Access

No structure, object, excavation nor growth shall be constructed, reconstructed, altered, placed, installed, or planted within the right-of-way of a County Highway until an access permit has been issued by the Highway Commissioner. Any proposed placement of an object, structure, or growth shall be clearly noted on the access permit application and shall be limited to items such as mail boxes, fire number posts, culverts, apron end walls, delineators, reflectors, and items specifically required for construction of an access. No objects which are of a non-breakaway design shall be allowed within the clear zone of the County Trunk Highway, as defined by the Wisconsin Department of Transportation Facilities Development Manual Chapter 11.0. Said permit shall be placed in clear view as near to the point of proposed construction or access as possible.

An access permit shall expire one year from the date of issuance. All construction must be completed within this time with the final approval inspection made by the Highway Commissioner. The Highway Commissioner may extend approval of an access permit once for a maximum of an additional six (6) months.

The permit recipient shall be liable for all materials, labor and other costs connected with the construction of the access within the highway right-of-way. The County shall not be liable for any damage or injury which results from the construction of an access. Iowa County shall not be responsible for any maintenance of a private access/access culvert including the removal of snow, ice, or sleet from the access.

Temporary driveways. A temporary driveway may be installed under the issuance of a one-time per property Work-in-Right-of-Way permit; however, the temporary driveway must be removed within one year of the date of the issuance of the Work-in-Right-of-Way permit. The removal of the driveway must restore the right-of-way to its' pre-existing condition. And any temporary driveway constructed shall meet the requirements of this ordinance with exception to the centerline-to-centerline driveway spacing requirements listed in Section 5 (d) (6) listed herein.

(d) Hazard Marking and Lighting

Any access location during construction within the right-of-way shall be provided with adequate hazard marking and lighting to prevent possible accidents. The hazard marking and lighting shall be the responsibility of the owner of the parcel to which the access will enter. Driveway markers may be installed at access points to aid in entry during low visibility timeframes. Any markers utilized shall be designed as a breakaway type when struck by a vehicle.

Lighting for delineation of driveways shall not be allowed within the right of way. Owners may install lighting of low intensity along their driveways on private property; off of highway right of way in accordance with any zoning requirements.

Wisconsin State Statute 346.41 (3) precludes the use of any red or amber reflector within the highway right of way. Landowners shall be allowed to install blue reflectors to illuminate private entrances at night or during poor visibility to facilitate entry. Reflectors, if installed on the right-of-way; shall be located within ten (10) feet of the right-of-way line and along the driveway. Reflectors installed on right-of-way shall be retroreflective in compliance with the Manual of Uniform Traffic Control Devices and 3 inches in diameter. Reflectors shall be allowed in a vertical arrangement of one to three. The top of the top reflector shall be mounted at a height of four

(4) feet above the near edge of the driveway surface it is installed to delineate.

(f) Appeals and Variances.

The purpose of this Ordinance is to establish criteria for provision of safe ingress/egress access to/from the County Trunk Highway system. Section 5 of this Ordinance sets criterion for the determination of driveway siting in a safe manner. Such criteria include driveway width minimums, side road spacing, driveway to driveway spacing, maximum number of accesses for a parcel, free and clear of obstruction vision triangles, construction requirements, and other aspects. In addition, stopping sight distance is utilized to establish clear visibility for motorists to react to any potential obstructions in their path of motion. Therefore, the burden of proof for the creation of a hardship on a landowner aggrieving a decision made in the administration of this ordinance shall lie with the landowner.

A landowner may aggrieve a decision made by the Department through an Access Appeal or Variance Request. An Appeal or Variance, when requested; shall be submitted by the applicant in writing to the Highway Commissioner. The appeal or request shall accompany the Highway Access Permit and specify the legal description or tax parcel ID number of the parcel, access location in question, and the reason therefore given.

An Appeal shall be filed for a situation where the landowner disagrees with the decision of the Highway Commissioner with administration or interpretation of the Ordinance.

Variance shall be requested in the situation when a landowner is requesting a siting criteria tolerance other than what is established within this ordinance (such as CL-CL spacing, side road spacing, etc.).

Any person aggrieved by any decision made in the administration of this ordinance may appeal to the Iowa County Public Works Committee. Requests for Appeal or Variance shall be filed within thirty (30) calendar days following the administrative decision by the Highway Commissioner. Requests shall be charged a Committee Review fee of \$525 dollars to cover the costs for the Public Works committee meeting and advertisement determined as follows:

- a. Per diems \$375.
- b. Advertisement \$150.
- c. Committee Appeals / Variance fee of \$525.00

The Public Works Committee shall make a decision on the appeal within sixty (60) calendar days from the day the appeal was filed. The decision of the Public Works Committee shall be made by the majority present.

(g) Violations and Penalties

- 1) Violations may be pursued by either the issuance of a citation, referral to the District Attorney's Office as a formal complaint or both as authorized by this Ordinance.
- Any construction which is in violation of this Ordinance or occurs without a permit therefore; shall immediately cease upon written order or the placement of a notification of violation at the site by Iowa County or the Highway Commissioner, and construction may not resume until the order is released by the County or the Highway Commissioner.
- 3) Violations of this Ordinance shall be prosecuted by Iowa County Corporation Counsel upon referral from the Highway Commissioner.
- 4) Any person who fails to comply with the provisions of this ordinance, or with any order of Iowa County or the Highway Commissioner issued in accordance with this ordinance, may be subject to a forfeiture of not less than \$10.00 nor more than \$200.00 plus court costs for each violation. The issuance of a citation by Iowa County shall not be deemed as waiver of further enforcement action, and payment of this citation shall not be deemed as compliance. Each violation and each day in which a violation continues to exist shall constitute a separate offense.
- 5) After the fact fees: The following fees apply for construction of a driveway begun before a required permit is secured:
 - a. First Offense Triple the regular fee
 - b. Second Offense Quadruple the regular fee
 - c. Third Offense Quadruple the regular fee plus a citation.

Each offense is exonerated if, after 36 months, there have been no subsequent offenses by the property owner. These fees pertain to the property owner regardless whether the effected property is the same from one offense to another; and regardless of who may have installed the driveway.

TYPE "A" RESIDENTIAL ACCESS

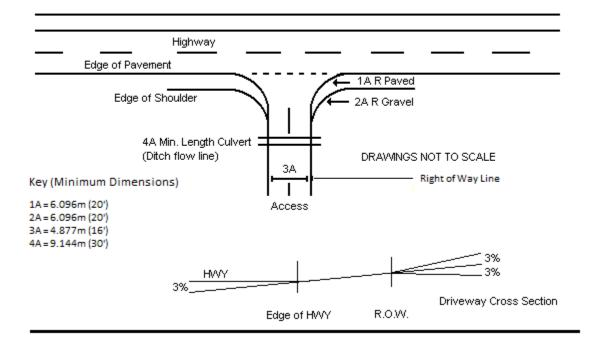
Highway Edge of Pavement 1A R Paved Edge of Shoulder 2A R Gravel 4A Min. Length Culvert (Ditch flow line) DRAWINGS NOT TO SCALE ЗA Right of Way Line Key (Minimum Dimensions) Ī 1A = 6.096m (20') Access 2A = 6.096m (20') 3A = 3.659m (12') 4A=9.146m (30') 3% 3% HWY 3% Driveway Cross Section R.O.W. Edge of HVVY

Access Design Standards

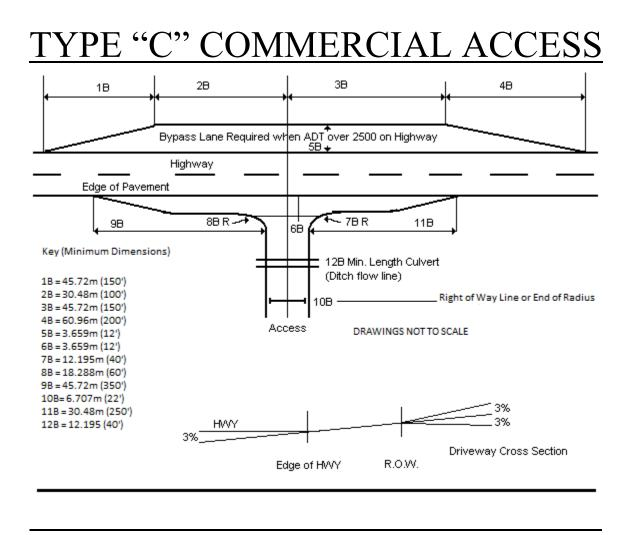
For Access Described in Section 5 f. (12a)

<u>TYPE "B" AGRICULTURAL FIELD</u> <u>ACCESS</u>

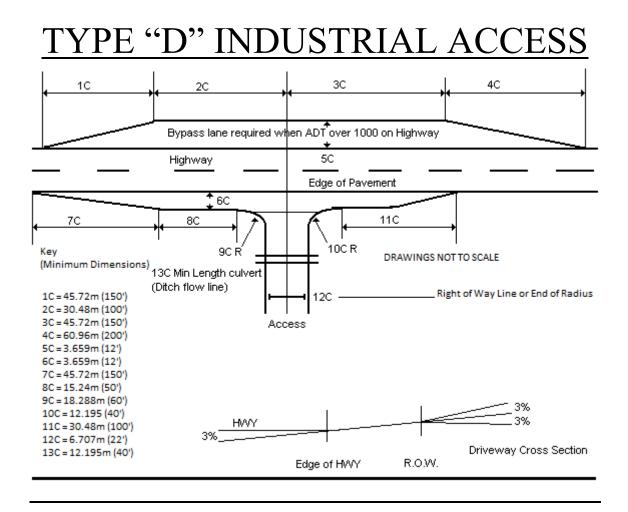
Access Design Standards



For Access Described in Section 5 f. (12b)

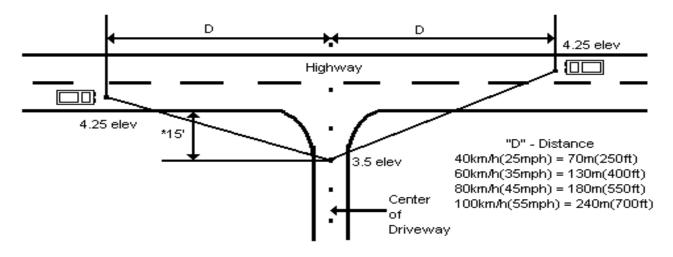


For Access Described in Section 5 f. (12c)



For Access Described in Section 5 f. (12d)

VISION CORNER DIAGRAM



DRAVINGS NOT TO SCALE

For Access Described in Section 5 f. (15)